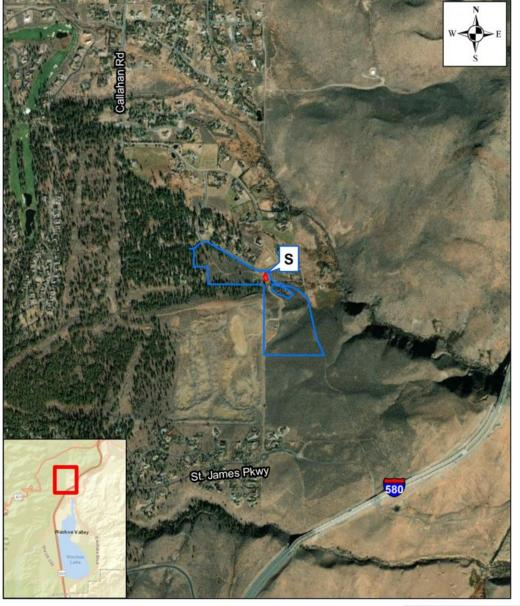
Dales Lane Sewer Lift Station Board of Adjustment – June 2, 2022

PROJECT LOCATION

- 4890 Callahan Ranch Trail at Dales Lane
- +/- 5,244 sq. ft. portion of APN 148-130-04
- Southeast of Montreux
- North of St. James Village





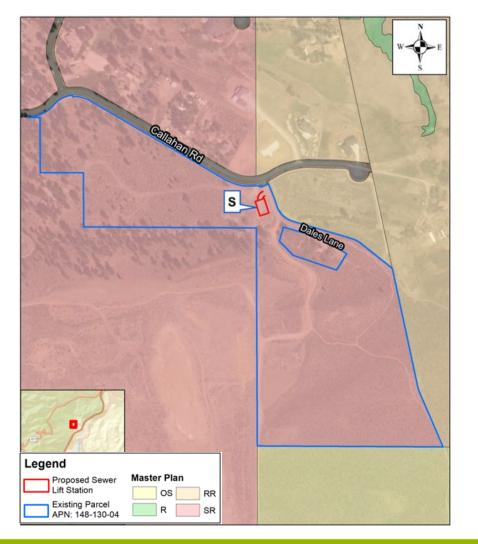
PROJECT LOCATION



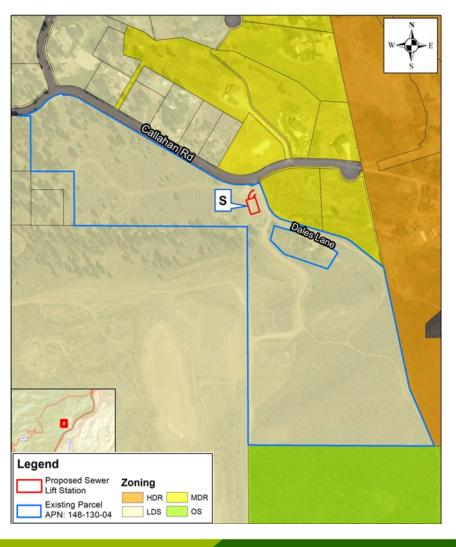
S

LAND USE DESIGNATIONS

MASTER PLAN - Suburban Residential



ZONING - Low Density Suburban





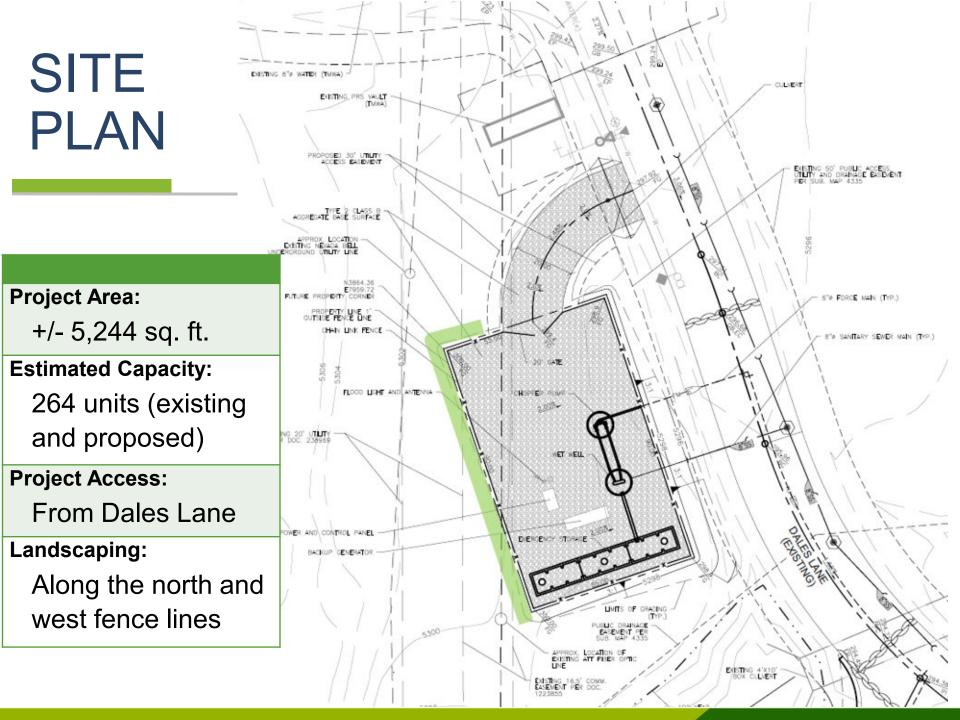
APPLICATION



SPECIAL USE PERMIT

For the installation of a sewer lift station (Utility Services)

Modified landscape standards



EXAMPLE OF EQUIPMENT







Q&A

